

COUNTRYSIDE · CONNECTED · CREATIVE

DOCUMENTS SUBMITTED IN SUPPORT

OP5 APPENDIX 4.12 - HERITAGE STRATEGY

www.otterpoolpark.org March 2022



APPLICATION CONTENTS

Chapter 17 Waste and resource management

Please refer to ES Contents page which provides a full list of ES Appendices

OP2 Colvering Letter OP6 Appendix 4.2 Development Specification Colour Studies OP2 Planning Fee OP5 Appendix 4.2 Site Boundary and Parameter Plans OP5 Appendix 1.3 Toor OP5 Appendix 1.3 Too Risk Assessment and Surface Water Drainage Strategy OP3 Until ne Planning Application Form, including relevant certificates & CIL Form. OP6 Appendix 4.3 Alternative Parameter Plans (with permitted waste facility in situ) OP5 Appendix 1.5 Planning Planning Planning Planning Application Form, Until providing Strategy OP6 Appendix 4.3 Strategic Design Principles OP6 Appendix 1.6 Pransport Assessment Toral providing Strategy Non-technical Summary Documents submitted in support OP6 Appendix 2.6 Commitments Register OP6 Appendix 1.6 Transport Assessment Transport Strategy Chapter II bround Chapter 2 EIA Approach and Methodology OP6 Appendix 2.7 Commitments Register OP6 Appendix 1.6 Framework Travel Plan Afficial Framework Travel Plan Chapter 2 EIA Approach and Methodology OP6 Appendix 4.2 Illustrative plans OP6 Appendix 4.2 Illustrative plans OP6 Gegarding the permitted wasts facility) OP6 Gegarding the permitted wasts facility) OP6 Gegardix 1.2 Milne	Applica	tion Administration	Documents submitted for approval			pendix 12.5	Kentish Vernacular Study and	
OPS Appendix 28 Alternative Parameter Plans (with permitted waste facility in situ) OPS Appendix 15. OPS Appendix 15. OPS Appendix 16. OPS Appendix 17. OPS App	OP1	Covering Letter	OP5 Appendix 4.1	DP5 Appendix 4.1 Development Specification			Colour Studies	
OPS Appendix 28 Alternative Parameter Plans (with permitted waste facility) in situ (with permitted waste facility) oPS Appendix IS2 (Pos Appendix IS2) Water Cycle Study (PS Appendix IS2) (PS Appendix IS2) Water Cycle Study (PS Appendix IS2) (PS Appendix IS2) Water Cycle Study (PS Appendix IS2) (PS Appendix IS2) Water Cycle Study (PS Appendix IS2) (PS Appendix IS2) Water Cycle Study (PS Appendix IS2) (PS Appendix IS2) Water Cycle Study (PS Appendix IS2) (PS Appendix IS2) Water Cycle Study (PS Appendix IS2) (PS Appendix IS2) Water Cycle Study (PS Appendix IS2) (PS Appendix IS2) (PS Appendix IS2) Water Cycle Study (PS Appendix IS2) (PS Appendix IS2) (PS Appendix IS2) (PS Appendix IS2) Water Cycle Study (PS Appendix IS2) (PS	OP2	Planning Fee	OP5 Appendix 4.2 Site Boundary and Parameter Plans		OP5 Appendix 14.1		3,	
Chapter Statement Chapter Chapter Statement Chapter	OP3	Outline Planning Application Form,	OP5 Appendix 2.8		OP5 Ap	pendix 15.1		
Part Statement Stateme		including folevant sertificates & SETSITI.	OP5 Appendix 4.3	Strategic Design Principles	OP5 Ap	pendix 15.2	Water Cycle Study	
Documents submitted in support OP5 Appendix 16.5 Provincental Statement which assesses the impact of the proposed development on the following topics: Chapter Introduction Chapter 2 EIA Approach and Methodology Chapter 3 Development and Consideration of Alternatives Chapter 4 The Site and Proposed Development Chapter 5 Agriculture and Soils Chapter 7 Ecology and Biodiversity Chapter 7 Ecology and Biodiversity Chapter 8 Cilmate Change Chapter 9 Cultural Heritage Chapter 9 Cultural Heritage Chapter 10 Geology, Hydrology and Land Quality Chapter 11 Human Health Chapter 12 Indiscounce and Silvand Quality Chapter 13 Noise and Vibration CP5 Appendix 4.1 Corps. OP5 Appendix 4.5 Indiscounce and Statement Chapter 14 Ceology and Biodiversity Chapter 15 Ceology. Hydrology and Land Quality Chapter 16 Seology. Hydrology and Land Quality Chapter 17 Indiscounce and Silvand Corps. OP5 Appendix 4.1 Corps. OP5 Appendix					OP5 Ap	pendix 16.4	Transport Assessment	
OP5 Appendix 26 Chapter IIntroduction Chapter 2 EIA Approach and Methodology Chapter 3 Development and Consideration of Alternatives Chapter 4 The Site and Proposed Development Chapter 5 Agriculture and Soils Chapter 6 Air Quality Chapter 7 Ecology and Biodiversity Chapter 8 Climate Chapter 8 Climate Chapter 9 Culturel Heritage Chapter 9 Culturel Heritage Chapter 10 Geology, Hydrology and Land Quality Chapter 11 Human Health Chapter 12 Ela Approach and Methodology Chapter 3 Development and Consideration of Alternatives Chapter 4 The Site and Proposed Development Chapter 5 Agriculture and Soils Chapter 6 Air Quality Chapter 7 Ecology and Biodiversity Chapter 8 Climate Change Chapter 9 Culturel Heritage Chapter 9 Culturel Heritage Chapter 10 Geology, Hydrology and Land Quality Chapter 11 Landscape and Visual Impact Chapter 12 Landscape and Visual Impact Chapter 13 Noise and Vibration Chapter 14 Socioeconomic effects and community Chapter 15 Surface water resources and flood risk OP5 Appendix 4.15 OP5 Appendix 4.15 OP5 Appendix 4.16 OP5 Appendix 4.16 OP5 Appendix 4.17 OP5 Appendix 4.17 OP6 Guide to the Planning Application OP7 Spatial Vision OP6 Planning and Delivery Statement OP9 Sustainability Statement OP9 Sustainability Statement OP9 Sustainability Statement OP10 Monitoring and Evaluation Framework document Facilities Strategy OP11 Mobility Vision Report OP12 User-centric travel document OP14 Cultural and Creative Strategy OP15 Statement of Community Involvement OP15 Statement of Community Involvement OP16 Appendix 4.15 Overarching Delivery Management Strategy OP16 Supplemental Statement of Community Involvement OP17 Spatial Vision OP18 Appendix 4.18 Overarching Delivery Management Plan					ОР5 Ар	pendix 16.5	Transport Strategy	
Provision mental statement which assesses the impact of the proposed development on the following topics: Chapter Introduction		•			OP5 Appendix 16.6 Framework Travel Plan			
Chapter 1 ElA Approach and Methodology Chapter 2 ElA Approach and Methodology Chapter 3 Development and Consideration of Alternatives Chapter 4 The Site and Proposed Development Chapter 5 Agriculture and Soils Chapter 6 Air Quality Chapter 7 Ecology and Biodiversity Chapter 8 Climate Change Chapter 9 Cultural Heritage Chapter 9 Capter 10 Geology, Hydrology and Land Quality Chapter 10 Geology, Hydrology and Land Quality Chapter 11 Landscape and Visual Impact Chapter 12 Landscape and Visual mapact Chapter 13 Surface water resources and flood risk Chapter 15 Surface water resources and flood risk Chapter 16 Chapter 17 Surface water resources and flood risk Chapter 18 Chapter 19 Surface water resources and flood risk Chapter 18 Chapter 19 Surface water resources and flood risk Chapter 10 Chapter 10 Surface water resources and flood risk Chapter 10 Chapter 10 Surface water resources and flood risk Chapter 10 Chapter 10 Chapter 10 Chapter 10 Surface water resources and flood risk Chapter 10 Chapter 10 Chapter 10 Chapter 10 Chapter 11 Chapter 11 Chapter 12 Chapter 11 Chapter 12 Chapter 11 Chapter 12 Chapter 12 Chapter 12 Chapter 12 Chapter 12 Chapter 13 Chapter 14 Chapter 15 Chapter 15 Surface water resources and flood risk Chapter 16 Chapter 17 Chapter 18 Surface water resources and flood risk Chapter 18 Surface water resources and flood risk Chapter 19 Chapter 19 Surface water resources and flood risk Chapter 19 Chapter 19 Chap	OP5		1.1	9	OP5 Ap	pendix 17.2	Minerals Assessment	
Chapter 2 EIA Approach and Methodology Chapter 3 Development and Consideration of Alternatives Chapter 4 The Site and Proposed Development Chapter 5 Agriculture and Soils Chapter 6 Air Quality Chapter 7 Ecology and Biodiversity Chapter 8 Climate Change Chapter 9 Cultural Heritage Chapter 10 Geology, Hydrology and Land Quality Chapter 11 Human Health Chapter 12 Landscape and Visual Impact Chapter 13 Noise and Vibration Chapter 14 Socioeconomic effects and community Chapter 15 Surface water resources and flood risk Chapter 16 Surface water resources and flood risk CP5 Appendix 4.1 Illustrative accommodation schedule Illustrative plans OP6 Guide to the Planning Application OP7 Spatial Vision OP7 Spatial Vision OP8 Planning and Delivery Statement OP9 Sustainability Statement OP9 Sustainability Statement OP10 Monitoring and Evaluation Framework document Facilities Strategy OP11 Mobility Vision Report OP12 User-centric travel document OP13 Access and Movement Mode Share Targets OP14 Access and Movement Mode Share Targets OP15 Appendix 4.15 Overarching Delivery Management Strategy OP15 Statement of Community Involvement OP5 Appendix 4.16 Design and Access Statement OP5 Appendix 4.16 Overarching Delivery Management Plan	Observation		or or apportant 2.7	,	OP5 Ap	pendix 17.3	Outline site waste management plan	
Chapter 3 Development and Consideration of Alternatives Chapter 4 The Site and Proposed Development Chapter 5 Agriculture and Soils Chapter 6 Air Quality Chapter 7 Ecology and Biodiversity Chapter 8 Climate Change Chapter 9 Cultural Heritage Chapter 10 Geology, Hydrology and Land Quality Chapter 11 Human Health Chapter 12 Landscape and Visual Impact Chapter 13 Noise and Vibration Chapter 14 Socioeconomic effects and community Chapter 15 Surface water resources and flood risk Chapter 15 Surface water resources and flood risk Chapter 16 Chapter 17 Seciology and Land Consideration of Alternatives OP5 Appendix 4.5 Indicative phasing plan OP5 Appendix 4.8 Utilities Strategy OP5 Appendix 4.9 Community Development and Facilities Strategy OP5 Appendix 4.11 Green Infrastructure Strategy OP1 Mobility Vision Report OP1 Mobility Vision Report OP1 Mobility Vision Report OP1 Mobility Vision Report OP2 User-centric travel document OP3 Appendix 4.13 Governance and Stewardship Strategy OP3 Access and Movement Mode Share Targets OP5 Appendix 4.14 Housing Strategy (including affordable housing strategy) OP1 Cultural and Creative Strategy OP1 Statement of Community Involvement OP5 Appendix 4.15 Overarching Delivery Management Strategy OP1 Statement of Community Involvement OP5 Appendix 4.16 Design and Access Statement OP5 Appendix 4.17 Overarching Delivery Management Plan			OP5 Appendix 4.4	Illustrative accommodation schedule				
Chapter 4 The Site and Proposed Development Chapter 5 Agriculture and Soils Chapter 6 Air Quality Chapter 7 Ecology and Biodiversity Chapter 8 Climate Change Chapter 9 Cultural Heritage Chapter 10 Geology, Hydrology and Land Quality Chapter 11 Human Health Chapter 12 Landscape and Visual Impact Chapter 13 Noise and Vibration Chapter 14 Socioeconomic effects and community Chapter 15 Surface water resources and flood risk Chapter 15 Surface water resources and flood risk CP5 Appendix 4.6 Indicative phasing plan OP5 Appendix 4.8 Utilities Strategy Utilities Strategy OP9 Sustainability Statement Community Development and Facilities Strategy OP10 Monitoring and Evaluation Framework document Facilities Strategy OP11 Mobility Vision Report OP5 Appendix 4.12 Heritage Strategy OP12 User-centric travel document OP5 Appendix 4.13 Governance and Stewardship Strategy OP13 Access and Movement Mode Share Targets OP5 Appendix 4.14 Housing Strategy (including affordable housing strategy) OP15 Statement of Community Involvement Supplemental Statement of Community Involvement OP5 Appendix 4.15 Overarching Delivery Management Strategy OP16 Supplemental Statement of Community Involvement Supplemental Statement of Community Involvement			OP5 Appendix 4.5	Illustrative plans	OP6	Guide to t	the Planning Application	
Chapter 5 Agriculture and Soils OP5 Appendix 4.8 Utilities Strategy OP9 Sustainability Statement Chapter 6 Air Quality OP5 Appendix 4.9 Energy Strategy OP9 Sustainability Statement Chapter 7 Ecology and Biodiversity OP5 Appendix 4.10 Community Development and Facilities Strategy OP10 Monitoring and Evaluation Framework document Chapter 8 Climate Change OP5 Appendix 4.11 Green Infrastructure Strategy OP11 Mobility Vision Report Chapter 9 Cultural Heritage OP5 Appendix 4.12 Heritage Strategy OP12 User-centric travel document Chapter 10 Geology, Hydrology and Land Quality OP5 Appendix 4.13 Governance and Stewardship Strategy Chapter 11 Human Health OP5 Appendix 4.14 Housing Strategy (including affordable housing strategy) Chapter 12 Landscape and Visual Impact Chapter 13 Noise and Vibration OP5 Appendix 4.15 Overarching Delivery Management Strategy Chapter 14 Socioeconomic effects and community Chapter 15 Surface water resources and flood risk OP5 Appendix 9.25 Conservation Management Plan			OP5 Appendix 4.6	Indicative phasing plan	OP7	Spatial Vi	sion	
Chapter 6 Air Quality Chapter 7 Ecology and Biodiversity Chapter 8 Climate Change Chapter 9 Cultural Heritage Chapter 10 Geology, Hydrology and Land Quality Chapter 11 Landscape and Visual Impact Chapter 12 Chapter 13 Noise and Vibration Chapter 14 Socioeconomic effects and community Chapter 15 Surface water resources and flood risk OP5 Appendix 4.9 OP5 Appendix 4.9 OP5 Appendix 4.10 OP5 Appendix 4.10 OP5 Appendix 4.11 OP5 Appendix 4.11 OP5 Appendix 4.11 OP5 Appendix 4.12 OP6 Appendix 4.12 OP6 Appendix 4.12 OP6 Appendix 4.13 OP6 Appendix 4.14 OP6 Appendix 4.15 OP6 Appendix 4.16 OP6 Appendix 4.16 OP6 Appendix 4.17 OP6 Appendix 4.18 OP7 Appendix 4.19 OP6 Appendix 4.19 OP6 Appendix 4.10 OP6 Appendix 4.10 OP6 Appendix 4.10 OP6 Appendix 4.11 OP6 Appendix 4.11 OP6 Appendix 4.12 OP6 Appendix 4.12 Heritage Strategy OP10 Mohitoring and Evaluation Framework document Mobility Vision Report User-centric travel document OP13 Access and Movement Mode Share Targets OP14 Cultural and Creative Strategy OP15 Statement of Community Involvement OP16 Appendix 4.16 OP17 Cultural and Creative Strategy OP18 Statement of Community Involvement OP18 Appendix 4.16 OP19 Abpendix 4.10 OP10 Mohitoring and Evaluation Framework document Mobility Vision Report User-centric travel document OP10 Access and Movement Mode Share Targets OP11 Access and Movement Mode Share Targets OP11 Cultural and Creative Strategy OP12 User-centric travel document OP14 Cultural and Creative Strategy OP15 Statement of Community Involvement OP15 Appendix 4.16 OP16 Supplemental Statement of Community Involvement OP16 Supplemental Statement of Community Involvement OP17 OP18 OP18 OP18 OP18 OP18 OP18 OP18 OP18		· · · · · · · · · · · · · · · · · · ·	OP5 Appendix 4.8	Utilities Strategy	OP8			
Chapter 7 Ecology and Biodiversity Chapter 8 Climate Change Chapter 9 Cultural Heritage Chapter 10 Geology, Hydrology and Land Quality Chapter 11 Human Health Chapter 12 Landscape and Vibration Chapter 13 Noise and Vibration Chapter 14 Socioeconomic effects and community Chapter 15 Surface water resources and flood risk OP5 Appendix 4.16 Community Development and Facilities Strategy OP10 Monitoring and Evaluation Framework document OP10 Monitoring and Evaluation Framework document OP11 Mobility Vision Report OP12 User-centric travel document OP13 Access and Movement Mode Share Targets OP13 Access and Movement Mode Share Targets OP14 Cultural and Creative Strategy OP15 Statement of Community Involvement OP15 Appendix 4.16 Overarching Delivery Management Strategy OP16 Supplemental Statement of Community Involvement OP16 Supplemental Statement of Community Involvement OP17 Supplemental Statement of Community Involvement OP18 OP19 Supplemental Statement of Community Involvement OP19 Supplemental Statement of Community Involvement OP19 Supplemental Statement of Community Involvement OP19 OP19 Supplemental Statement of Community Involvement OP19 OP19 Supplemental Statement of Community Involvement OP19 OP19 OP19 Supplemental Statement of Community Involvement OP18 OP19 OP19 Supplemental Statement of Community Involvement OP18 OP19 OP19 OP19 OP19 OP19 OP19 OP19 OP19		3	OP5 Appendix 4.9	Energy Strategy		•	•	
Chapter 8 Climate Change Chapter 9 Cultural Heritage Chapter 10 Geology, Hydrology and Land Quality Chapter 11 Human Health Chapter 12 Landscape and Visual Impact Chapter 13 Noise and Vibration Chapter 14 Socioeconomic effects and community Chapter 15 Surface water resources and flood risk Chapter 15 Surface water resources and flood risk OP5 Appendix 4.11 Green Infrastructure Strategy OP1 Mobility Vision Report User-centric travel document OP1 Appendix 4.12 User-centric travel document OP1 Access and Movement Mode Share Targets OP1 Cultural and Creative Strategy OP1 Cultural and Creative Strategy OP1 Statement of Community Involvement OP5 Appendix 4.15 Overarching Delivery Management Strategy OP16 Supplemental Statement of Community Involvement OP5 Appendix 4.16 Design and Access Statement OP5 Appendix 9.25 Conservation Management Plan			OP5 Appendix 4.10	Community Development and			'	
Chapter 9 Cultural Heritage Chapter 10 Geology, Hydrology and Land Quality Chapter 11 Human Health Chapter 12 Landscape and Visual Impact Chapter 13 Noise and Vibration Chapter 14 Socioeconomic effects and community Chapter 15 Surface water resources and flood risk OP5 Appendix 4.11 Green infrastructure strategy OP12 User-centric travel document OP5 Appendix 4.12 Governance and Stewardship Strategy OP13 Access and Movement Mode Share Targets OP5 Appendix 4.14 Housing Strategy (including affordable housing strategy) OP14 Cultural and Creative Strategy OP15 Statement of Community Involvement OP5 Appendix 4.15 Overarching Delivery Management Strategy OP16 Supplemental Statement of Community Involvement OP5 Appendix 4.16 Design and Access Statement OP5 Appendix 4.16 Conservation Management Plan		,	11	Facilities Strategy '				
Chapter 10 Geology, Hydrology and Land Quality Chapter 11 Human Health Chapter 12 Landscape and Visual Impact Chapter 13 Noise and Vibration Chapter 14 Socioeconomic effects and community Chapter 15 Surface water resources and flood risk OP5 Appendix 4.13 Governance and Stewardship Strategy (including affordable housing strategy) OP5 Appendix 4.14 Housing Strategy (including affordable housing strategy) OP5 Appendix 4.15 Overarching Delivery Management Strategy OP13 Access and Movement Mode Share Targets OP14 Cultural and Creative Strategy Statement of Community Involvement OP15 Surface water resources and flood risk OP5 Appendix 4.15 Overarching Delivery Management Strategy OP16 Surface water resources and flood risk OP5 Appendix 4.16 Overarching Delivery Management Plan		9	OP5 Appendix 4.11	Green Infrastructure Strategy		,	1	
Chapter 11 Human Health Chapter 12 Landscape and Visual Impact Chapter 13 Noise and Vibration Chapter 14 Socioeconomic effects and community Chapter 15 Surface water resources and flood risk Chapter 15 Chapter 16 Chapter 17 Surface water resources and flood risk Chapter 17 Human Health OP5 Appendix 4.15 Governance and stewards ilp strategy (including affordable housing strategy) Chapter 18 OP5 Appendix 4.16 OP5 Appendix 4.16 Overarching Delivery Management Strategy Chapter 19 OP5 Appendix 4.16 OP5 Appendix 4.16 OP5 Appendix 4.16 Conservation Management Plan Chapter 19 OP5 Appendix 4.16 OP5 Appendix		9	OP5 Appendix 4.12	Heritage Strategy	OP12	User-cen	tric travel document	
Chapter 12 Landscape and Visual Impact Chapter 13 Noise and Vibration Chapter 14 Socioeconomic effects and community Chapter 15 Surface water resources and flood risk OPS Appendix 4.14 Housing strategy (including affordable housing strategy) OPS Appendix 4.15 Overarching Delivery Management Strategy OPS Appendix 4.16 Design and Access Statement OPS Appendix 4.16 Design and Access Statement OPS Appendix 4.16 Conservation Management Plan		,	OP5 Appendix 4.13	Governance and Stewardship Strategy	OP13	Access ar	nd Movement Mode Share Targets	
Chapter 13 Noise and Vibration OP5 Appendix 4.15 Overarching Delivery Management Strategy Chapter 14 Socioeconomic effects and community Chapter 15 Surface water resources and flood risk OP5 Appendix 9.25 Conservation Management Plan			OP5 Appendix 4.14	Housing Strategy (including affordable	OP14	Cultural a	and Creative Strategy	
Chapter 14 Socioeconomic effects and community Chapter 15 Surface water resources and flood risk OP5 Appendix 4.16 Design and Access Statement OP5 Appendix 9.25 Conservation Management Plan	Chapter	· · · · · · · · · · · · · · · · · · ·		housing strategy)	OP15	Statemen	nt of Community Involvement	
Chapter 14 Socioeconomic effects and community OP5 Appendix 4.16 Design and Access Statement ' Chapter 15 Surface water resources and flood risk OP5 Appendix 9.25 Conservation Management Plan	Chapter		OP5 Appendix 4.15	Overarching Delivery Management Strategy	OP16	Suppleme	ental Statement of Community Involvement	
	Chapter	14 Socioeconomic effects and community	OP5 Appendix 4.16	Design and Access Statement				
Chapter 16 Transport OP5 Appendix 9.26 Schedule Monument Consent Decision	Chapter	15 Surface water resources and flood risk	OP5 Appendix 9.25	Conservation Management Plan				
	Chapter	16 Transport	OP5 Appendix 9.26	Schedule Monument Consent Decision				

Health Impact Assessment

Retail Impact Assessment

OP5 Appendix 11.1

OP5 Appendix 11.2



1.1 Purpose of this Heritage Strategy

Otterpool Park will be a new settlement planned on garden city principles and responding to its unique setting and context in the heart of the Kent countryside, close to the coastal town of Folkestone. The creation of the Otterpool Park is to be achieved through approval of an Outline Application for planning permission to Folkestone & Hythe District Council (FHDC) Local Planning Authority (LPA). The outline planning application seeks planning permission for up to 8,500 homes, new retail, office, and leisure and community floorspace, including health and education facilities. The development will provide significant, high quality public realm and open space. This Heritage Strategy forms part of a suite of documents in support of the application.

There is an extraordinarily rich and significant heritage in this area of Kent. It is essential that this heritage is protecting and preserved within the future development of Otterpool Park.

Furthermore, there are substantial benefits heritage can provide to the new garden town, to a well-considered place and vibrant local community. Heritage will be a catalyst for cultural, economic, and social regeneration in this part of Kent by encouraging heritage tourism, aligned with the aims of the Folkestone & Hythe District Heritage Strategy.

The purpose of this Heritage Strategy is to ensure this rich heritage plays a clear and positive role in informing placemaking design for future development of Otterpool Park, enriching the lives of the communities who will live and work there.

This Heritage Strategy:

- Defines a heritage vision for preserving, protecting and integrating heritage at Otterpool Park
- Establishes strategic priorities for the historic environment, as guiding principles for the management and integration of known heritage features and future discoveries to defined heritage outcomes
- illustrates how placemaking decisions and proposed outcomes now and in the future have been and will be made through design informed by heritage
- defines actions and commitments, which will be built upon as heritage understanding develops, to realise these outcomes.

A tiered approach is proposed for the planning application. This strategy defines how progression of actions and commitments needed to realise proposed heritage outcomes will be managed through these tiers, and as the depth of current heritage understanding develops across the site.

This Heritage Strategy defines heritage outcomes and actions needed to achieve successful integration of heritage into the future development of Otterpool Park under three key headings:

01 Known heritage features within the outline planning application area of Otterpool Park

These known heritage features are:

- i Westenhanger Castle & the remains of its historic deer park
- ii Lympne Airfield and Military Remains
- iii Prehistoric Barrows
- iv Roman Villa
- v Former Folkestone Racecourse
- vi Hillhurst Farm

For each of these features the Heritage Strategy defines:

- i strategic priorities and defined heritage outcomes for their integration into Otterpool Park,
- ii actions to be taken to achieve these outcomes, with responsibilities and timelines for these actions.

02 Known features and future discoveries within the wider historic environment in the outline planning application area of Otterpool Park

This includes the rich tapestry of archaeological remains that have been discovered, and those that are yet to be discovered, in the proposed area of Otterpool Park.

The depth of heritage understanding currently varies across the site and the totality of significant heritage within the proposed masterplan area is not yet known. Considerable potential still exists for further important but as yet unknown archaeology to be encountered.

The strategy therefore defines overarching policies to cover such eventualities, and how they will be addressed within the masterplan development.

03 Heritage features which are outside the outline planning application area of Otterpool Park

The Heritage Strategy includes principles for preserving settings of designated and non-designated heritage assets outside the development area but close by. This will include identifying the opportunities for enhancement, interpretation, and education to improve public engagement with and appreciation of the heritage as part of the new garden town plan.

Through the actions defined in this Heritage Strategy, the rich heritage of Otterpool Park will successfully influence the achievement of a new high-quality and coherently designed garden town that is a distinctive place to work, live and create.

1.2 Otterpool Park Heritage Vision

The overall project vision for Otterpool Park is for a landscape-led community that integrates green and blue infrastructure with the existing historic features and communities, focused on a set of key values: connectivity, creativity and the use and enjoyment of the countryside.

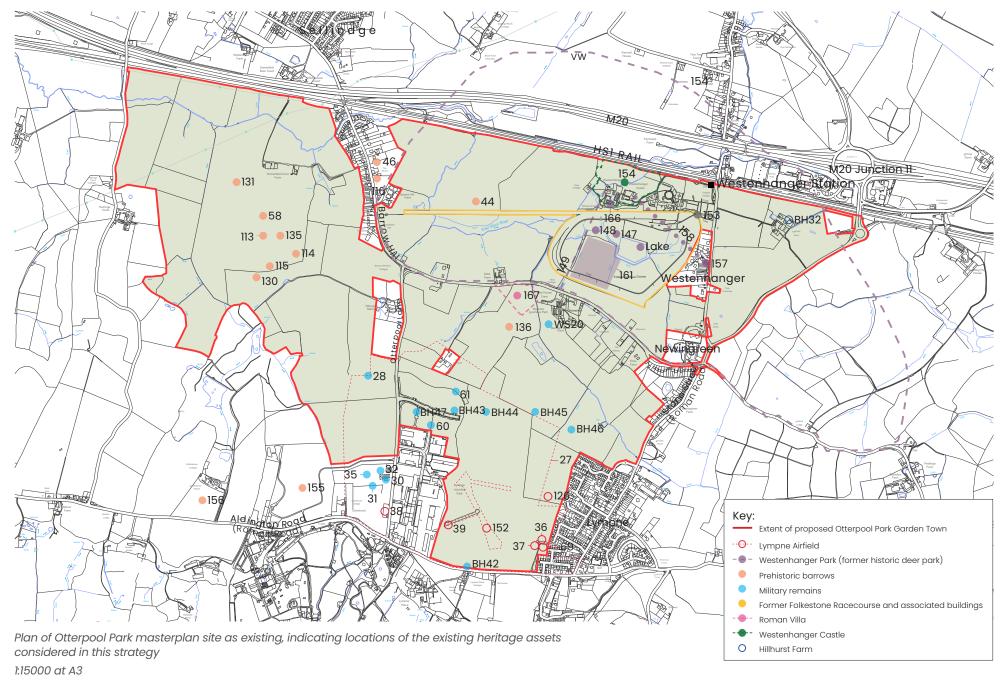
Key to the successful design and implementation of this new development therefore will be the sensitive incorporation and enhancement of the rich and multilayered heritage of this unique area of the Kent Downs.

The Heritage Vision for Otterpool Park is to ensure that the historic environment plays an active role in creating a new community with a sense of identity, place and memory, rooted in its historic context, enriching the lives of the community who will live and work there.

Conservation, enhancement, and increased accessibility of historic places will enrich the design of the garden town, with the Grade I listed Scheduled Ancient Monument Westenhanger Castle at its heart, and the centrepiece of the site's heritage (as defined in the Strategic Design Principles included in this application).

Heritage features from the large-scale: including Westenhanger Castle, the Causeway and elements of Westenhanger Castle's deer park, to the small: including WWII bunkers at Lympne Airfield and associated military remains are integrated into the masterplan. Together with the historic landscape they create a richly diverse series of open spaces. Features including the Prehistoric barrows will become defining and recognisable landmarks within the proposed new public realm spaces of the town, with improved physical and visual connections to and between them, including green links that follow historic routes, watercourses, hedgerows, and hillsides.

Heritage trails will link the features together, giving visitor from the local community and beyond an outing with purpose and meaning at Otterpool Park, as well as reinforcing the historic links between preserved elements.



7



2.1 Our current understanding of known heritage at Otterpool Park

This section of the Heritage Strategy provides a brief description of the key heritage features currently known within the outline planning application area of Otterpool Park (the OPA), including their current use, condition, and heritage significance.

Significance assessment of all currently known heritage features and archaeological remains can be found in the Environmental Statement (Ch. 9) accompanying the outline planning application, and in the Cultural Heritage Mitigation Strategy (included at Appendix A of this Heritage Strategy), as well as the Cultural Heritage Desk Based Assessments and other baseline reports described in the table below.

Further archaeological evaluation/reports associated with Tier 2 and 3 applications will also be required for known assets as well as those not yet known and still to be identified as investigations across the outline planning application area evolve.

To date (by March 2022) several desk-based studies and archaeological fieldwork investigations have already been conducted as part of the project, as set out within the table included here. The studies and fieldwork have been critical in developing our understanding of the presence, condition, and significance of heritage features of Otterpool Park. Full understanding of heritage significance is vital in developing and implementing the aims and actions that will enable the project to meet its heritage vision and ensure that heritage plays an effective and successful role in informing placemaking design for the future of Otterpool Park.

The depth of heritage understanding currently varies across the site. Further heritage assessment studies and fieldwork investigations are needed for each relevant phase to inform and implement the proposed outcomes for successful integration of the known heritage at Otterpool Park included at section 3.0 of this document.

Our current understanding of the historic environment at O	tterpool Park
Desk-based studies	Archaeological Fieldwork
Cultural Heritage Desk Based Assessment, 2016 and Addendum 2018	Geophysical Surveys of the site, 2017-2021
Archaeological Appraisal and Fieldwork Strategy, 2017	Archaeological Watching Brief of Ground Investigations, 2018
Historic Landscape Characterisation and Farmstead Analysis, 2017	Archaeological Trial Trenching, 2017-18 & 2020
Historic Buildings and Structures Appraisal, 2017	Geoarchaeological Test Pits, 2020-21
Westenhanger Castle Statement of Significance, 2017	Drone Survey of the Racecourse and the field containing the Roman Villa, 2018
Westenhanger Castle Conservation Management Plan & Use Strategy (Arcadis, 2018)	
Prehistoric Barrows, Statement of Significance, 2018	
Roman Villa, Statement of Significance, 2018	
Appraisal of the historic landscape at Westenhanger Castle, 2018	
Desk-based Geoarchaeological Assessment of the site's Pleistocene and Early Holocene Stratigraphy	
Westenhanger Castle Proposed Use & Redevelopment Strategic Masterplan, Purcell 2020	
Westenhanger Castle Conservation Management Plan, Purcell 2021	

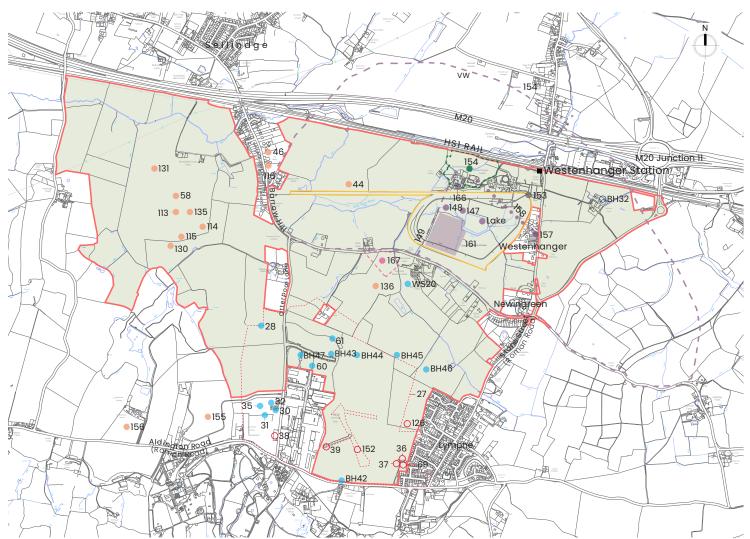
2.2 Key known heritage features within the outline planning application area

- Westenhanger Castle and the remains of its historic deer park
- ii Lympne Airfield and Military Remains
- iii Prehistoric Barrows
- iv Roman Villa
- v Former Folkestone Racecourse
- vi Hillhurst Farm

The key known heritage features within the outline planning application area at Otterpool Park are shown here. They generally include several heritage assets which collectively form the feature. These assets are summarised within the tables included in the next sections of this document.



Plan of Otterpool Park masterplan site as existing, indicating locations of the existing heritage assets considered in this strategy 1:15000 at A3



Heritage significances are assigned within the tables; however, it should be noted that these significances may be subject to change as more information becomes available. Where known heritage assets are to be retained and integrated within the development at Otterpool Park this is shown within the tables.

Numbers given in brackets are project ID numbers assigned to features of heritage interest and used throughout the suite of planning application documents. In some cases, a group number has been given to an overarching heritage feature that has several individual features or buildings, for example Lympne Airfield (27), Folkestone Racecourse (153) and Hillhurst Farm (BH32) with the ID numbers for the individual features or buildings within them also being given.



View across part of the proposed development area for Otterpool Park Garden Town, looking north across the site of the Roman Villa

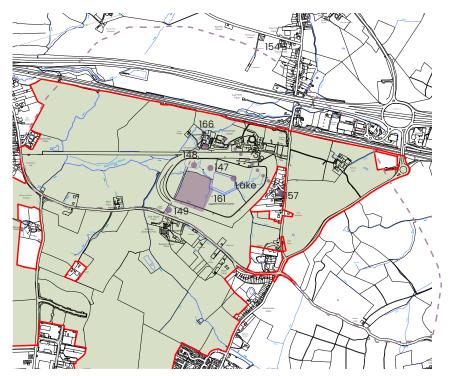
2.2.1 WESTENHANGER CASTLE & PARK

Westenhanger Castle and the remains of its historic deer park are within Otterpool Park Indicative Phase: Town Centre & Castle Park.

The heritage assets at Westenhanger Castle & Park are:

HERITAGE FEATURE	PROJECT ID	DESCRIPTION	HERITAGE SIGNIFICANCE	TO BE RETAINED
Westenhanger Castle	(SM6)	Scheduled Ancient Monument, and Grade I listed buildings. Castle Estate consisting of a 14-acre site based around the original moated courtyard with the remains of curtain walls, towers, and a drawbridge, a manor house in the former Inner Court, and a former Tudor Outer Court, including survivals of historic features above and below ground.	High	Yes
Westenhanger Castle Manor	(LB5)	Grade I Listed Building, and Scheduled Ancient Monument.	High	Yes
Westenhanger Castle Barns	(LB1)	Grade I Listed Building, and Scheduled Ancient Monument. 16 th Century Barns in Outer Court	High	Yes
Historic Deer Park	(154)	Remains of former historic deer park The former deer park is now fragmented with its original boundaries and configurations largely indeterminate.	Medium	No (though to be represented through the masterplan design)
Causeway	(149)	Scheduled Ancient Monument. Historic access route to Westenhanger Castle, partially surviving above ground as an earthwork.	High	Yes

HERITAGE FEATURE	PROJECT ID	DESCRIPTION	HERITAGE SIGNIFICANCE	TO BE RETAINED
Former Pound House & Track	(157) & (158)	The Pound House (157) once on Stone Street no longer exists. The former track (158) providing access between the Pound House and Westenhanger Castle is still clear, and survives below ground.	Low	n/a Yes
Former Tudor Garden	(166)	Former walled garden south of Westenhanger Castle. Survives below ground but poorly.	Medium	Yes
Historic Orchard	(161)	Now lost	Low	N/A (though to be represented through the masterplan design)
Remnant historic water features	(147) & (148)	Possible historic water features associated with the parkland landscape, now wetland habitats	Medium	Yes
Potential archaeological value and pre-castle archaeology	N/A	Possible archaeological remains, as yet unknown.	Tbc	Tbc (though presumption is to retain found archaeology)



Heritage Assets Key Plan Westenhanger Park (Former historic deer park)



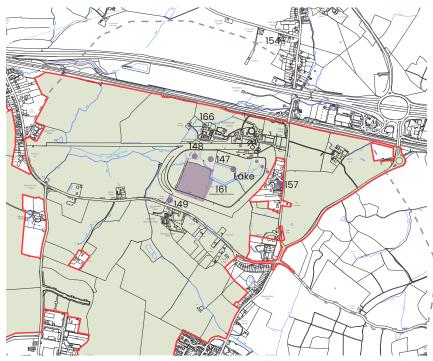


Georgian brick façade added to Westenhanger Castle in the 18th Century





Westenhanger Castle Barns (SM6), SAM and Grade I listed, 16th Century



Heritage Assets Key Plan - Westenhanger Park (Former historic deer park)



Existing site of former historic deer park associated with Westenhanger Castle, with 1896 plan overlaid and indicating key remaining heritage assets



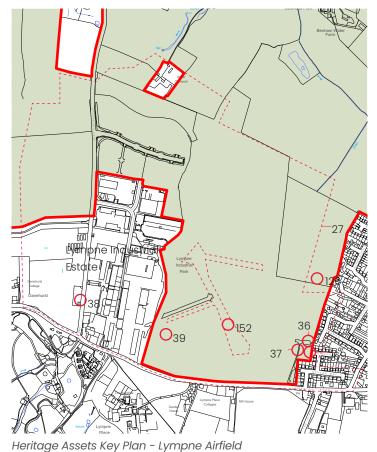
2.2.2 LYMPNE AIRFIELD AND MILITARY REMAINS


Lympne Airfield & Military Remains are within Otterpool Park Indicative Phase: Airfield Park.

The heritage assets included in this grouping of heritage features are:

Lympne Airfield (27) Former airfield site Covers most of the southern part of the Otterpool Park outline planning application site. Established 1916 and was used as a militarry airfield during WWI and WW2, in which it held a prominent strategic role. It was then a civil airfield until 1984. Medium Yes Battle Headquarters (WW2) (28) Well-preserved including concrete bunker, currently in an arable field Medium Yes Possible Pickett Hamilton Fort (WW2) (60) Existence unknown and does not appear above ground Medium Yes Concrete base (6i) Condition undocumented, assumed lost Low No Air Raid Shelter (WW2) (BH42) Extant Low Yes Pillboxes (BH43-47) No longer extant Low No Wall to rifle range (WW2) (126) Partially extant within trees Medium Yes Civil airfield runway (152) Can be seen from the air and ground. Some concrete remaining, but largely grass and trees Low Yes	HERITAGE FEATURE	PROJECT ID	DESCRIPTION	HERITAGE SIGNIFICANCE	TO BE RETAINED
Possible Pickett Hamilton Fort (WW2) Concrete base (6i) Condition undocumented, assumed lost Low No Air Raid Shelter (WW2) (BH42) Extant Low No Wall to rifle range (WW2) (152) Can be seen from the air and ground. Some concrete remaining, but largely grass and Medium Yes Low No No Yes Medium Yes	Lympne Airfield	(27)	Covers most of the southern part of the Otterpool Park outline planning application site. Established 1916 and was used as a military airfield during WWI and WW2, in which it held		No
Hamilton Fort (WW2) Concrete base (61) Condition undocumented, assumed lost Low No Air Raid Shelter (WW2) (BH42) Extant Low Yes Pillboxes (BH43-47) No longer extant Low No Wall to rifle range (WW2) Civil airfield runway (152) Can be seen from the air and ground. Some concrete remaining, but largely grass and Low Yes	•	(28)	Well-preserved including concrete bunker, currently in an arable field	Medium	Yes
Air Raid Shelter (WW2) (BH42) Extant Low Yes Pillboxes (BH43-47) No longer extant Low No Wall to rifle range (WW2) (126) Partially extant within trees Civil airfield runway (152) Can be seen from the air and ground. Some concrete remaining, but largely grass and Low Yes		(60)	Existence unknown and does not appear above ground	Medium	Yes
Pillboxes (BH43-47) No longer extant Wall to rifle range (126) Partially extant within trees (WW2) Civil airfield runway (152) Can be seen from the air and ground. Some concrete remaining, but largely grass and Low Yes	Concrete base	(61)	Condition undocumented, assumed lost	Low	No
Wall to rifle range (126) Partially extant within trees Medium Yes (WW2) Civil airfield runway (152) Can be seen from the air and ground. Some concrete remaining, but largely grass and Low Yes	Air Raid Shelter (WW2)	(BH42)	Extant	Low	Yes
(WW2) Civil airfield runway (152) Can be seen from the air and ground. Some concrete remaining, but largely grass and Low Yes	Pillboxes	(BH43-47)	No longer extant	Low	No
	_	(126)	Partially extant within trees	Medium	Yes
	Civil airfield runway	(152)		Low	Yes

PROJECT ID	DESCRIPTION	HERITAGE SIGNIFICANCE	TO BE RETAINED
(39)	Can be seen from the air and ground. Concrete, but largely grassed over	Low	No
(36)	Largely ruinous	Medium	Yes
(37)	Largely ruinous	Low	Yes
(38)	Largely ruinous	Low	Yes
(WS20) including (WS30-33)	Several buildings including a Nissen Hut, Common types. Much altered. Some buildings do not survive.	Low	No
	(39) (36) (37) (38) (WS20) including	(36) Largely ruinous (37) Largely ruinous (38) Largely ruinous (WS20) Several buildings including a Nissen Hut, Common types. Much altered. Some buildings including do not survive.	(39) Can be seen from the air and ground. Concrete, but largely grassed over Low (36) Largely ruinous Medium (37) Largely ruinous Low (38) Largely ruinous Low (WS20) Several buildings including a Nissen Hut, Common types. Much altered. Some buildings do not survive.





Lympne Airport in 1927



Entrance to the airport

Above images by Mike Charlton (www.aviationpostcard.co.uk)



Ground view of the hangers



Airfield in the 1960s with a playground in front of the carpark



Lympne Airfield with Aldington Road to the top of the photograph (looking south) 1930s. (SUMO Geophysics: for Archaeology and Engineering – July 2018)



Lympne Airfield, 1948 or 1949. (http://www.ukairfieldguide.net/)

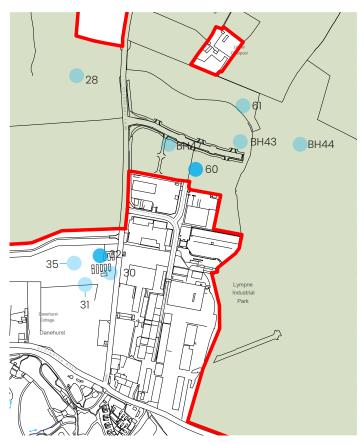


Lympne Airfield with the Lympne Industrial Estate visible on the left (west) of the photograph. (Google Earth, 2020)

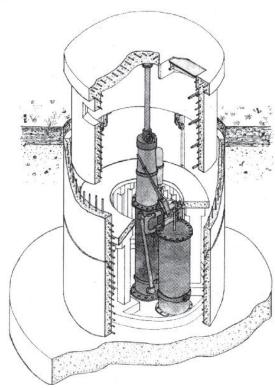


Aerial photograph of Lympne Airfield (27) today, showing the remains of the runways (152) and (39)





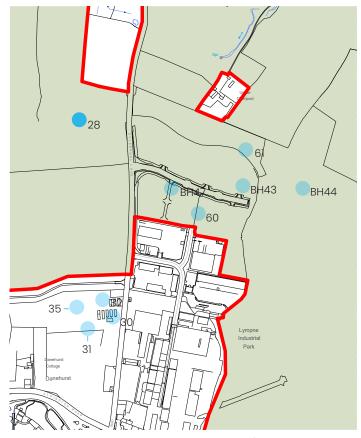
Heritage Assets Key Plan - Military Remains. (Pickett Hamilton Fort)



Drawing of a typical Pickett Hamilton Fort, by Henry Wills. (http://www.pillbox-study-group.org.uk/)



Pickett Hamilton Fort (32). Note: this is outside the application boundary but within the wider framework masterplan area.



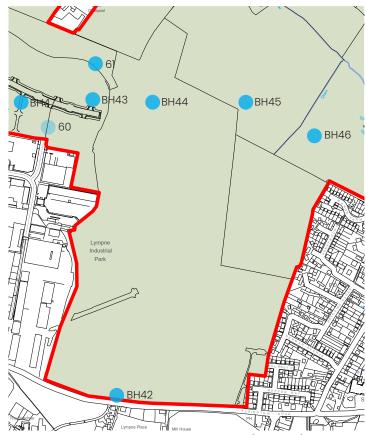
Heritage Assets Key Plan - Military Remains (Battle Headquarters)



The Battle HQ (28) bunker shelter entrance



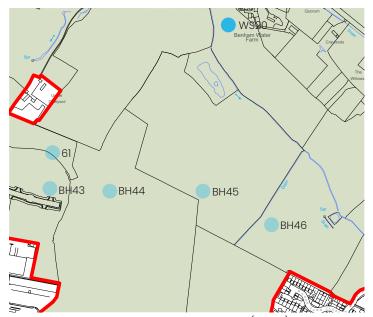
The Battle HQ (28) within the existing landscape setting



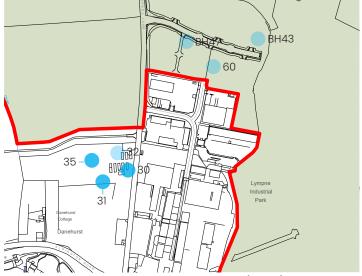


Heritage Assets Key Plan - Military Remains (Pillboxes)

Pillboxes 60, 61, BH43, BH44, to the northeast of Link Park Industrial Estate



Heritage Assets Key Plan - Military Remains (Other)



Heritage Assets Key Plan - Military Remains (Other)



Structures either under construction or partially demolished shown on the 1940s aerial photography



Ruins of further structures are still visible on Google Earth imaging (2020) but others have disappeared



Former Barracks Huts (35). Note: this is outside the application boundary but within the wider framework masterplan area.



Air Raid Shelter (31) and concrete wheel wash or former weigh bridge at Port Lympne. Note: this is outside the application boundary but within the wider framework masterplan area.



Former munitions store (WS20)



Gas decontamination building (30). Note: this is outside the application boundary but within the wider framework masterplan area.



Former munitions store and extant Nissen Hut (WS20)



Former munitions store (WS20)



Former Barracks Huts (35). Note: this is outside the application boundary but within the wider framework masterplan area.



Air Raid Shelters (31). Note: this is outside the application boundary but within the wider framework masterplan area.



Possible re-used WWII hut (WS20)

2.2.3 PREHISTORIC BARROWS

The Prehistoric Barrows occur across all phase areas of Otterpool Park.

The heritage assets forming the Prehistoric Barrows are:

HERITAGE FEATURE PROJECT ID DESCRIPTION

HERITAGE SIGNIFICANCE TO BE RETAINED

Prehistoric Barrows	(44)	Scheduled Ancient Monument Barrow East of Barrow Hill	High	Yes
	(58)	Scheduled Ancient Monument Barrow West of Barrow Hill	High	Yes
	(113)	Scheduled Ancient Monument Barrow West of Barrow Hill	High	Yes
	(114)	Scheduled Ancient Monument Barrow West of Barrow Hill	High	Yes
	(115)	Scheduled Ancient Monument Barrow West of Barrow Hill	High	Yes
	(130)	Scheduled Ancient Monument Barrow West of Barrow Hill	High	Yes
	(131)	Scheduled Ancient Monument Barrow West of Barrow Hill	High	Yes
	(135)	Scheduled Ancient Monument Barrow West of Barrow Hill	High	Yes
	(136)	Scheduled Ancient Monument Barrow near Roman Villa	High	Yes
	(253)	Ring ditch possible barrow north-east of racecourse lake. Heavily ploughed out	Medium	No
	(263)	Ring ditch possible barrow west of Castle. Heavily ploughed out	Medium	No
	(284)	Barrow west of the Castle. Heavily ploughed out	Medium	No