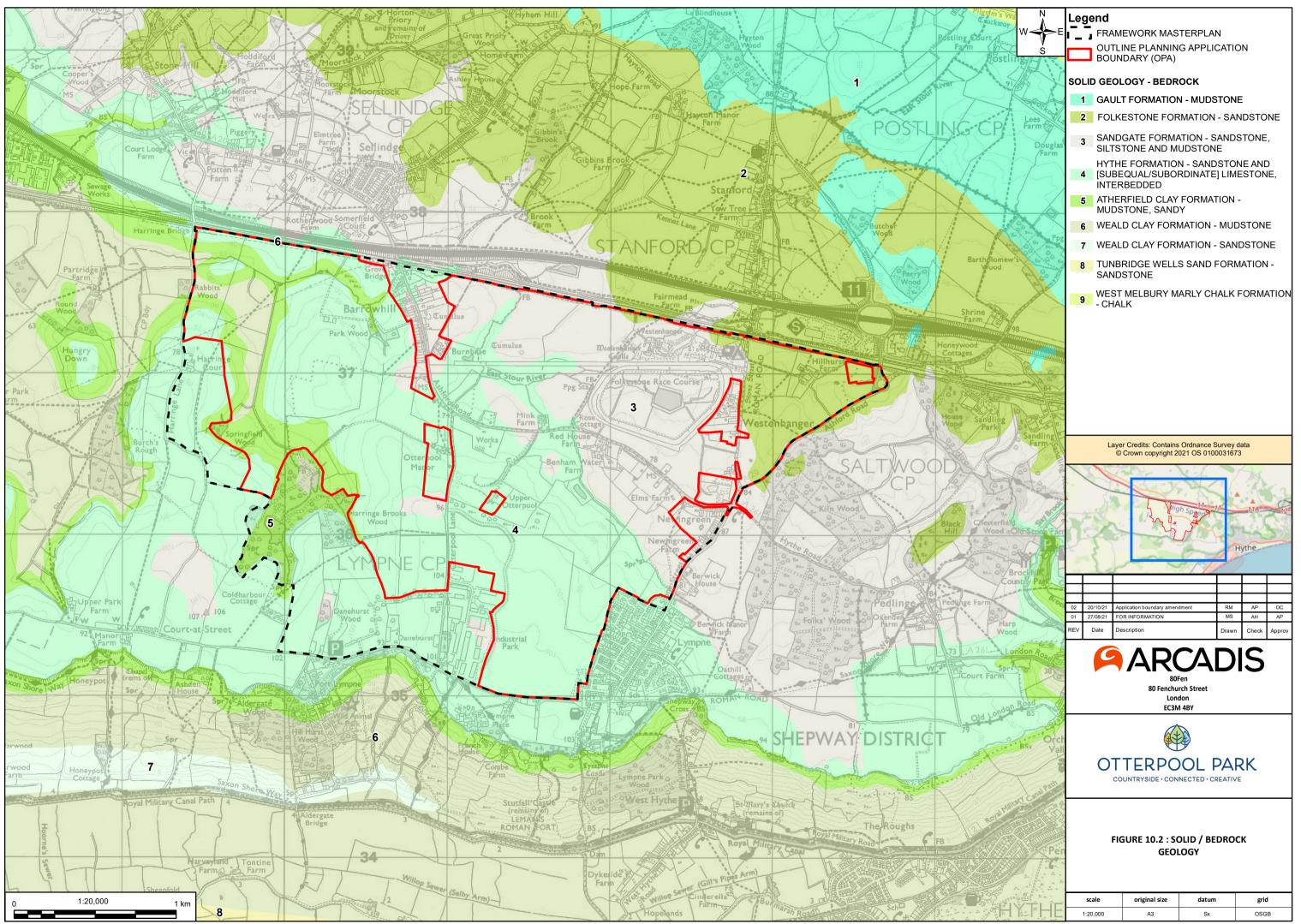
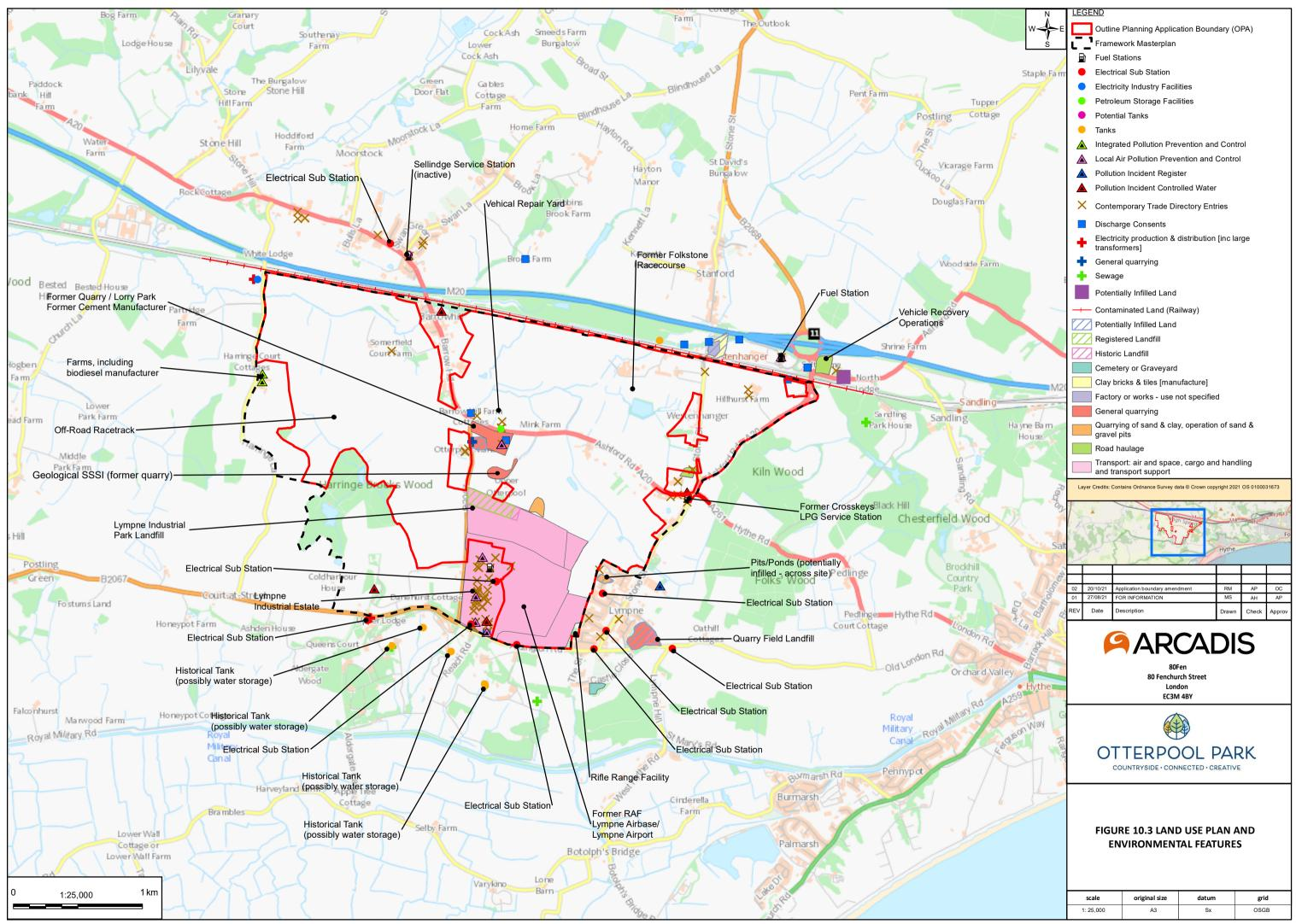


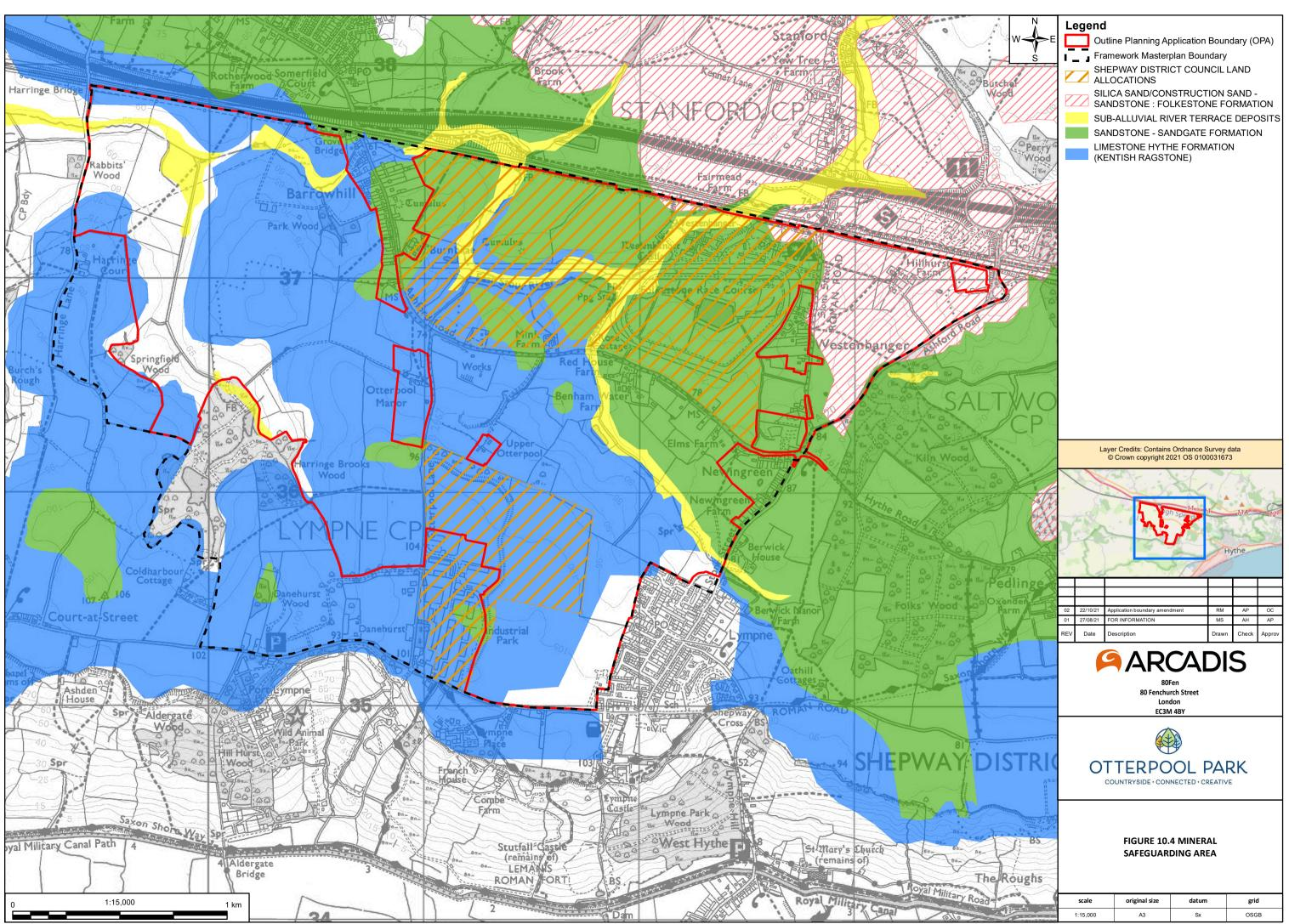
Document Path: C:\Users\psi01069\ARCADIS\10029956 - Otterpool Park Stage 4a - 23 GIS\Figures_2021\Geology\Figure 10 1 Superficial Deposits.mxd



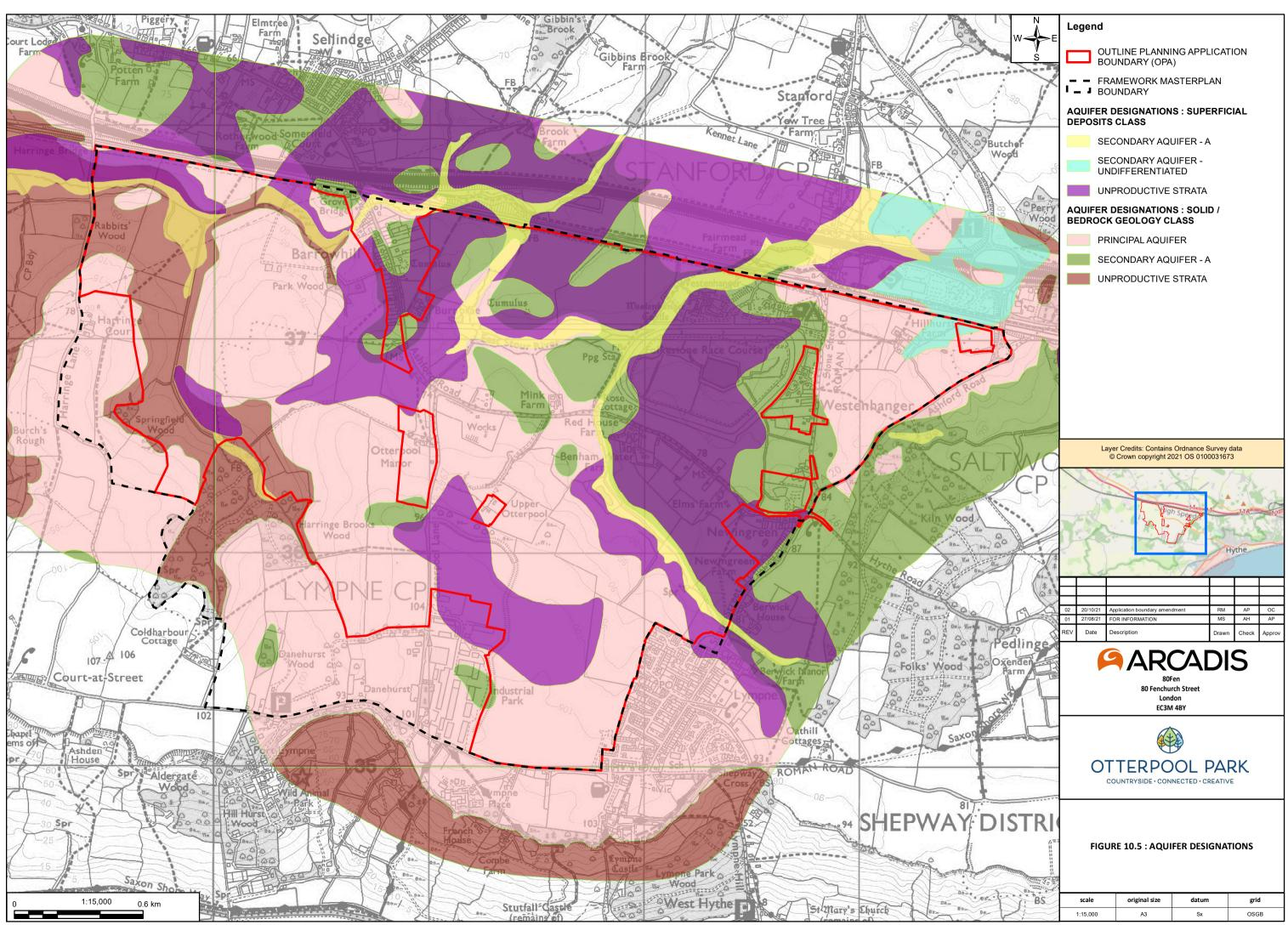
Document Path: C:\Users\psi01069\ARCADIS\10029956 - Otterpool Park Stage 4a - 23 GIS\Figures_2021\Geology\Figure 10.2 Solid_Bedrock Geology.mxd



C:\Users\psi01069\ARCADIS\10029956 - Otterpool Park Stage 4a - 23 GIS\Figures_2021\Geology\Figure 10.3 Land Use Plan and Environmental Features.mxd



Document Path: C:\Users\psi01069\ARCADIS\10029956 - Otterpool Park Stage 4a - 23 GIS\Figures_2021\Geology\Figure 10.4 Mineral Safeguarding Area.mxd



Document Path: C:\Users\psi01069\ARCADIS\10029956 - Otterpool Park Stage 4a - 23 GIS\Figures_2021\Geology\Figure 10.5 Aquifer designations.mxd