


Viewpoint 26 Baseline Photography

Date: October 2021

OTTERPOOL PARK
COUNTRYSIDE - CONNECTED - CREATIVE





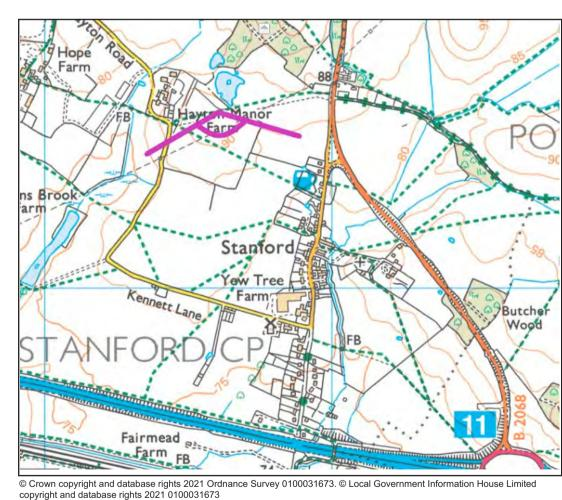
Viewpoint information: OS reference: 612549 E 138591 N Horizontal Field of View: 90 degrees (cylindrical) Canon EOS 5D MkIII

Viewpoint 27 Baseline Photograph (Left) Paper size: 841 x 594mm (A1 size) Lens: 50mm (Canon EF USM f1.4)


Direction: 177 degrees Printed image size: 820 x 240mm Camera height: 1.5m

Distance to site: 1276m Zoom factor: 100% Date & time: 02.04.2021 08.10

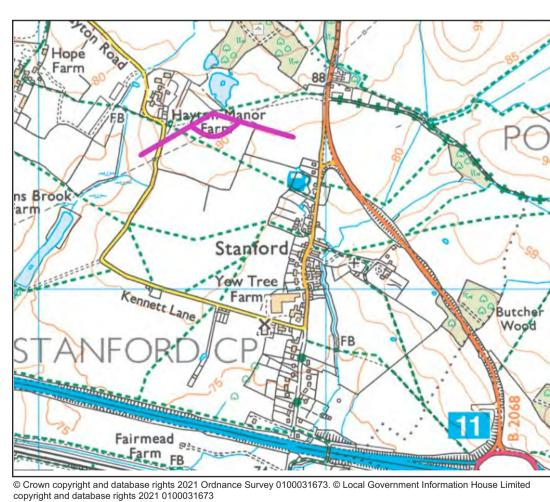




















Viewpoint 29 Baseline Photograph

Project: OTTERPOOL PARK Date: October 2021

OTTERPOOL PARK



Canon EOS 5D MkIII 50mm (Canon EF USM f1.4) 1.5m 29.03.2021 13.08



Viewpoint 02 Baseline Photograph

Project: OTTERPOOL PARK Date: October 2021

Viewpoint information: OS reference: Eye Level:
Direction:
Distance to site: 610016 E 142778 N 179.5m AOD 172.13 degrees 4913m


Horizontal Field of View: Paper size: Printed image size: Zoom factor:

90 degrees (cylindrical) 841 x 594mm (A1 size) 820 x 240mm 100%

Canon EOS 5D MkIII 50mm (Canon EF USM f1.4) 1.5m 02.04.2021 12.05 Camera: Lens: Camera height: Date & time:

OTTERPOOL PARK





Viewpoint 02 Wireline Drawing







Viewpoint 02 Baseline Photograph

Project: OTTERPOOL PARK
Date: October 2021

Viewpoint information:

OS reference:
Eye Level:
Direction:
Distance to site:

610018 E 142779 N 179.5m AOD 172.34 degrees 4913m Horizontal Field of View:
Principal distance:
Paper size:
Printed image size:
Zoom factor:

53.5 degrees (planar) 812.5mm 841 x 594mm (A1 size) 820 x 260mm

Camera: Ca Lens: 50 Camera height: 1.5 Date & time: 02 Visualisation: Ty

Canon EOS 5D MkIII 50mm (Canon EF USM f1.4) 1.5m 02.04.2021 12.05 Type 3


OTTERPOOL PARK
COUNTRYSIDE - CONNECTED - CREATIVE





Canon EOS 5D MkIII 50mm (Canon EF USM f1.4) 1.5m 02.04.2021 12.05





Viewpoint 02 Photomontage - Assessment Scenario 3 - Operation Year 15

Project: OTTERPOOL PARK

Date: October 2021

Viewpoint information: OS reference:
Eye Level:
Direction:
Distance to site:

610018 E 142779 N 179.5m AOD 172.34 degrees 4913m Horizontal Field of View: Principal distance: Paper size: Printed image size: Zoom factor: 53.5 degrees (planar) 812.5mm 841 x 594mm (A1 size) 820 x 260mm 150%

Camera: Canon E
Lens: 50mm (0
Camera height: 1.5m
Date & time: 02.04.20
Visualisation: Type 3

Canon EOS 5D MkIII 50mm (Canon EF USM f1.4) 1.5m 02.04.2021 12.05 Type 3







53.5 degrees (planar) 812.5mm 841 x 594mm (A1 size) 820 x 260mm 150%

Camera:
Lens:
Camera height:
Date & time:
Visualisation:

Canon EOS 5D MkIII 50mm (Canon EF USM f1.4) 1.5m 02.04.2021 12.05 Type 3

OTTERPOOL PARK
COUNTRYSIDE - CONNECTED - CREATIVE





Viewpoint 03 Baseline Photograph

Project: OTTERPOOL PARK Date: October 2021

Viewpoint information: OS reference: Eye Level: Direction:

Distance to site:

611433 E 141595 N 107.5m AOD 181.69 degrees 3998m

Horizontal Field of View: Paper size: Printed image size: Zoom factor:

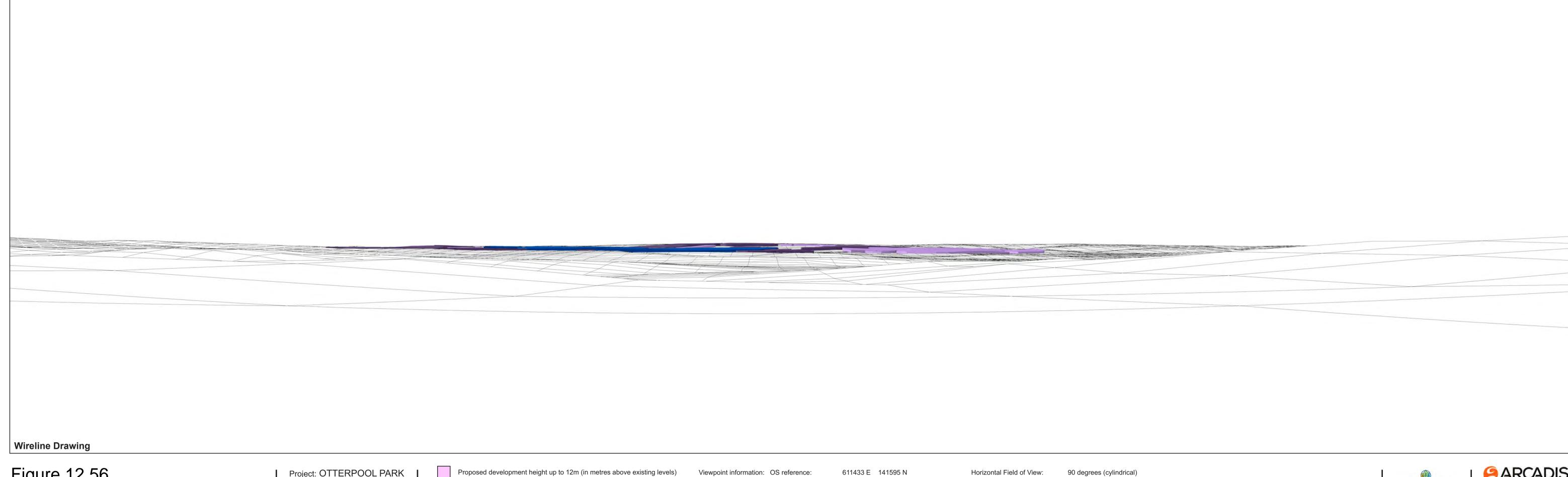
90 degrees (cylindrical) 841 x 594mm (A1 size) 820 x 240mm

Camera: Lens: Camera height: Date & time:

Canon EOS 5D MkIII 50mm (Canon EF USM f1.4) 1.5m 02.04.2021 11.10

OTTERPOOL PARK





Viewpoint 03 Wireline Drawing



