

Viewpoint 03 Baseline Photograph

Project: OTTERPOOL PARK Date: October 2021

Eye Level: Direction: Distance to site:

610018 E 142779 N 107.5m AOD 181.69 degrees

Horizontal Field of View: Principal distance: Paper size: Printed image size: Zoom factor:

53.5 degrees (planar) 812.5mm 841 x 594mm (A1 size) 820 x 260mm Camera: Camera height:

Canon EOS 5D MkIII 50mm (Canon EF USM f1.4) 1.5m 02.04.2021 11.10 Type 3

OTTERPOOL PARK





Viewpoint 03 Photomontage

Assessment Scenario 2 - Operation Year 0

Canon EOS 5D MkIII 50mm (Canon EF USM f1.4) 02.04.2021 11.10

OTTERPOOL PARK





Viewpoint 03 Photomontage - Assessment Scenario 3 - Operation Year 15

Project: OTTERPOOL PARK Date: October 2021

Eye Level: Direction: Distance to site:

610018 E 142779 N 107.5m AOD 181.69 degrees

Horizontal Field of View: Principal distance: Paper size: Printed image size: Zoom factor:

53.5 degrees (planar) 812.5mm 841 x 594mm (A1 size) 820 x 260mm

Canon EOS 5D MkIII 50mm (Canon EF USM f1.4) Camera: 1.5m 02.04.2021 11.10 Camera height: Type 3

OTTERPOOL PARK





Eye Level:


Direction:

Distance to site:

Canon EOS 5D MkIII 50mm (Canon EF USM f1.4) 1.5m 02.04.2021 11.10









Viewpoint 04 Baseline Photograph

3247m







Viewpoint 04 Baseline Photograph

Project: OTTERPOOL PARK
Date: October 2021

Viewpoint information: OS reference:
Eye Level:
Direction:
Distance to site:

613618 E 140373 N 182.5m AOD 209.12 degrees 3247m

Horizontal Field of View: Principal distance: Paper size: Printed image size: Zoom factor: 53.5 degrees (planar) 812.5mm 841 x 594mm (A1 size) 820 x 260mm Camera:
Lens:
Camera height:
Date & time:
Visualisation:

Canon EOS 5D MkIII 50mm (Canon EF USM f1.4) 1.5m 02.04.2021 12.05 Type 3


OTTERPOOL PARK
COUNTRYSIDE - CONNECTED - CREATIVE





Canon EOS 5D MkIII 50mm (Canon EF USM f1.4) 1.5m 02.04.2021 12.05 OTTERPOOL PARK
COUNTRYSIDE - CONNECTED - CREATIVE





Viewpoint 04 Photomontage - Assessment Scenario 3 - Operation Year 15

Project: OTTERPOOL PARK
Date: October 2021

Viewpoint information: OS reference:
Eye Level:
Direction:
Distance to site:

613618 E 140373 N 182.5m AOD 209.12 degrees 3247m

Horizontal Field of View:
Principal distance:
Paper size:
Printed image size:
Zoom factor:

53.5 degrees (planar) 812.5mm 841 x 594mm (A1 size) 820 x 260mm 150% Camera: Canon EOS
Lens: 50mm (Cano
Camera height: 1.5m
Date & time: 02.04.2021
Visualisation: Type 3

Canon EOS 5D MkIII 50mm (Canon EF USM f1.4) 1.5m 02.04.2021 12.05 Type 3

OTTERPOOL PARK
COUNTRYSIDE - CONNECTED - CREATIVE





53.5 degrees (planar) 812.5mm 841 x 594mm (A1 size) 820 x 260mm 150% Camera:
Lens:
Camera height:
Date & time:
Visualisation:

Canon EOS 5D MkIII 50mm (Canon EF USM f1.4) 1.5m 02.04.2021 12.05 Type 3 OTTERPOOL PARK
COUNTRYSIDE - CONNECTED - CREATIVE








Figure 12.62 Viewpoint 05 Wireline Drawing

Project: OTTERPOOL PARK Date: October 2021

Proposed development height up to 12m (in metres above existing levels) Proposed development height up to 15m (in metres above existing levels) Proposed development height up to 18m (in metres above existing levels)

Viewpoint information: OS reference: Direction: Distance to site: 614358 E 139553 N 153.5m AOD 222.90 degrees

Horizontal Field of View: Paper size: Printed image size: Virtual Camera height:







Viewpoint 06 Baseline Photograph

Project: OTTERPOOL PARK
Date: October 2021

Eye Level:
Direction:
Distance to site:

615657 E 139023 N 168.5m AOD 243.2 degrees 2809m


Horizontal Field of View: Principal distance: Paper size: Printed image size: 53.5 degrees (planar) 812.5mm 841 x 594mm (A1 size) 820 x 260mm

Camera: Canor Lens: 50mm Camera height: 1.5m Date & time: 29.03 Visualisation: Type 3

Canon EOS 5D MkIII 50mm (Canon EF USM f1.4) 1.5m 29.03.2021 09.22 Type 3

OTTERPOOL PARK
COUNTRYSIDE - CONNECTED - CREATIVE









Viewpoint 05 Photomontage - Assessment Scenario 3 - Operation Year 15

Project: OTTERPOOL PARK Date: October 2021

Viewpoint information: OS reference: Eye Level: Direction: Distance to site:

614358 E 139553 N 153.5m AOD 222.90 degrees

Horizontal Field of View: Principal distance: Paper size: Printed image size: Zoom factor:

53.5 degrees (planar) 812.5mm 841 x 594mm (A1 size) 820 x 260mm

Lens: Camera height: Date & time:

Canon EOS 5D MkIII 50mm (Canon EF USM f1.4) 1.5m 02.04.2021 10.40 Type 3

OTTERPOOL PARK





53.5 degrees (planar) 812.5mm 841 x 594mm (A1 size) 820 x 260mm 150%

Camera height: Date & time:

Canon EOS 5D MkIII 50mm (Canon EF USM f1.4) 1.5m 02.04.2021 10.40 Type 3

OTTERPOOL PARK





Viewpoint 06 Baseline Photograph

Project: OTTERPOOL PARK
Date: October 2021

Viewpoint information: OS reference:
Eye Level:
Direction:
Distance to site:

615657 E 139023 N 168.5m AOD 243.2 degrees 2809m


Horizontal Field of View:
Paper size:
Printed image size:
Zoom factor:

90 degrees (cylindrical) 841 x 594mm (A1 size) 820 x 240mm 100% Camera: Car Lens: 50n Camera height: 1.5 Date & time: 29.

Canon EOS 5D MkIII 50mm (Canon EF USM f1.4) 1.5m 29.03.2021 09.22

OTTERPOOL PARK
COUNTRYSIDE - CONNECTED - CREATIVE





Paper size:

Printed image size:
Virtual Camera height:







Viewpoint 06 Baseline Photograph

Project: OTTERPOOL PARK Date: October 2021

Eye Level: Direction: Distance to site:

615657 E 139023 N 168.5m AOD 243.2 degrees 2809m

Horizontal Field of View: Principal distance: Paper size: Printed image size:


53.5 degrees (planar) 812.5mm 841 x 594mm (A1 size) 820 x 260mm

Camera: Lens: Camera height: Date & time:

Canon EOS 5D MkIII 50mm (Canon EF USM f1.4) 1.5m 29.03.2021 09.22 Type 3

OTTERPOOL PARK
COUNTRYSIDE CONNECTED - CREATIVE





Assessment Scenario 2 - Operation Year 0

